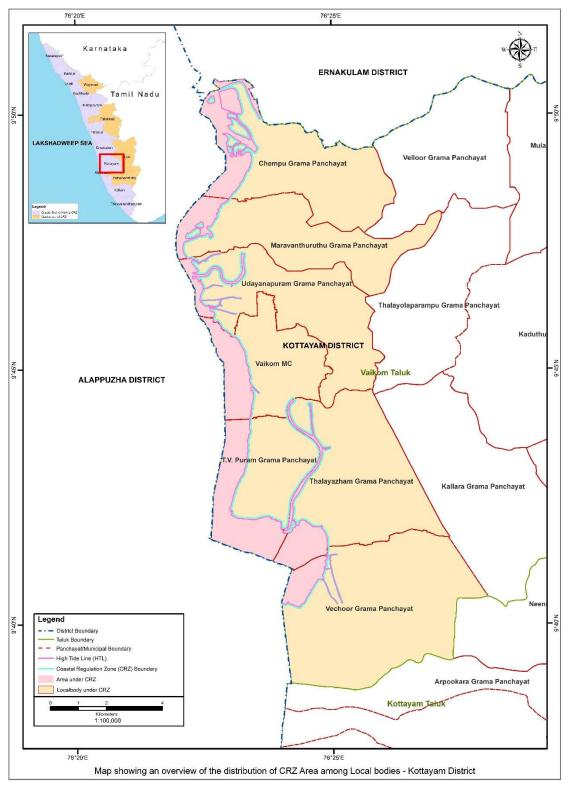
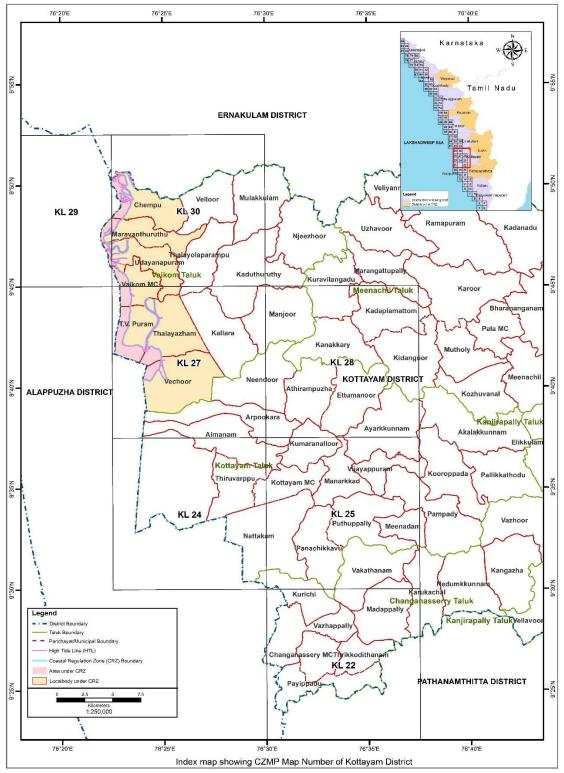
ANNEXURE-1

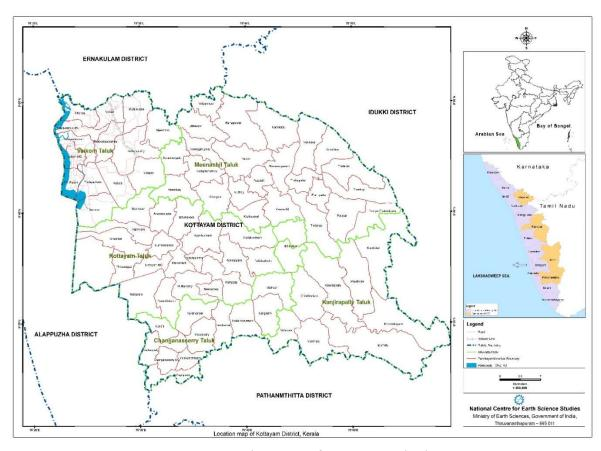
MAPS



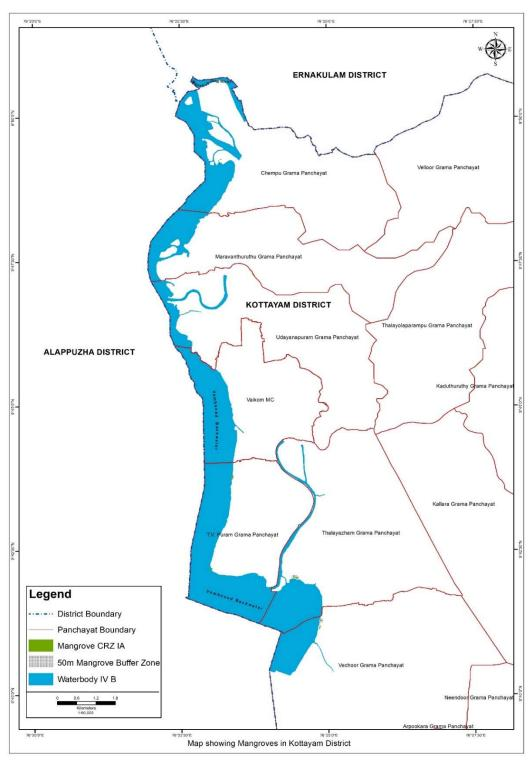
Map 1: An overview of distribution of CRZ (HTL) area within the Kottayam District



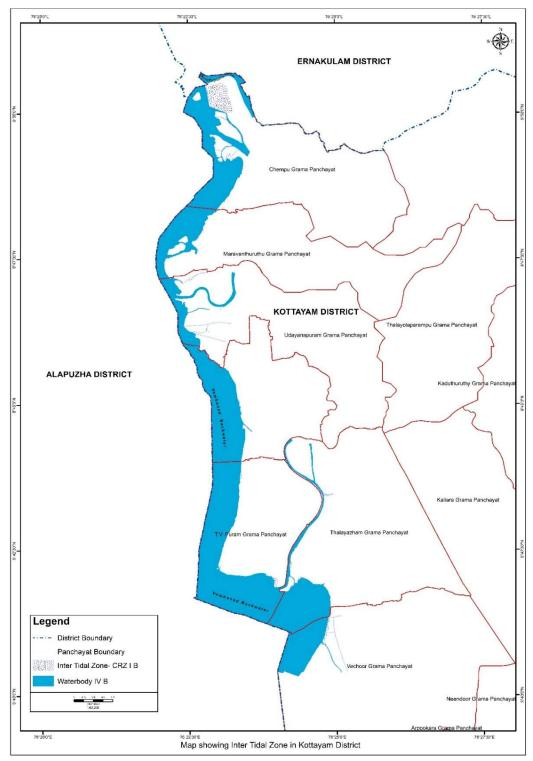
Map 2: Map grids with their numbers covering Kottayam District (7 map frames bearing Map Numbers KL-22, KL-24, KL-25, KL-27, KL-28, KL-29, KL-30)



Map 3: Location Map of Kottayam District



Map 4: Overall distribution of Mangroves in Kottayam District



Map 4: Inter Tidal Zone in Kottayam District